

Curing

Cameron Yates

DCBR



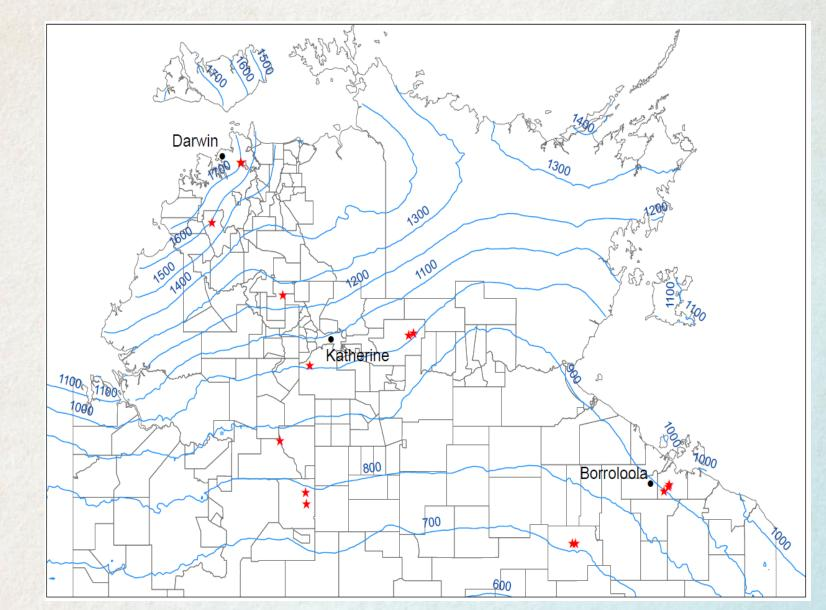
Funding

Northern Territory Natural Disaster Resilience Program (2013/2014 May 2014 – June 2015 (13 months)

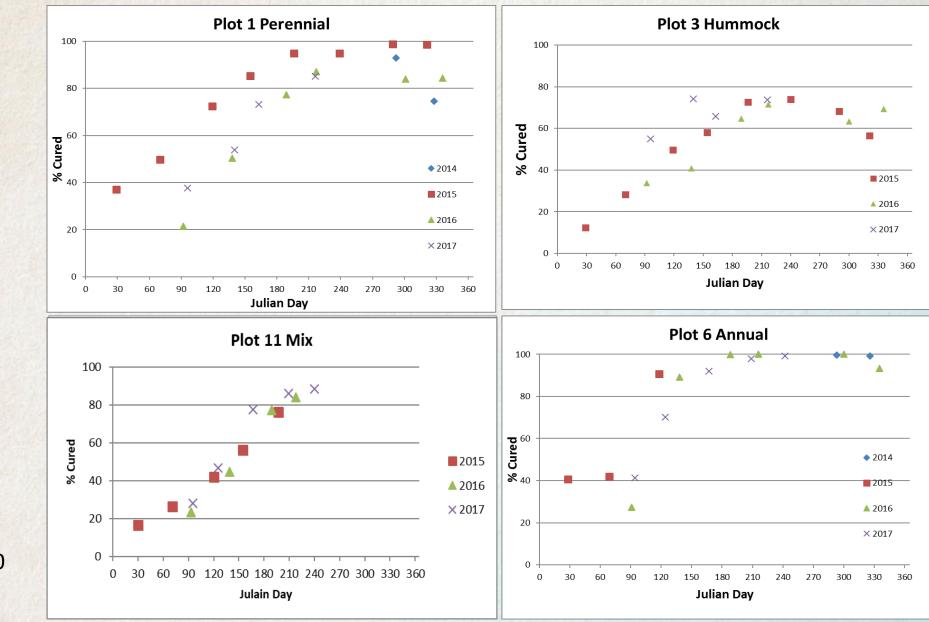
Northern Territory Natural Disaster Resilience Program (2015/2016) May 2017 – December 2017 (8 months)

Northern Territory Natural Disaster Resilience Program (2017/2018) May 2018 -

Plot locations

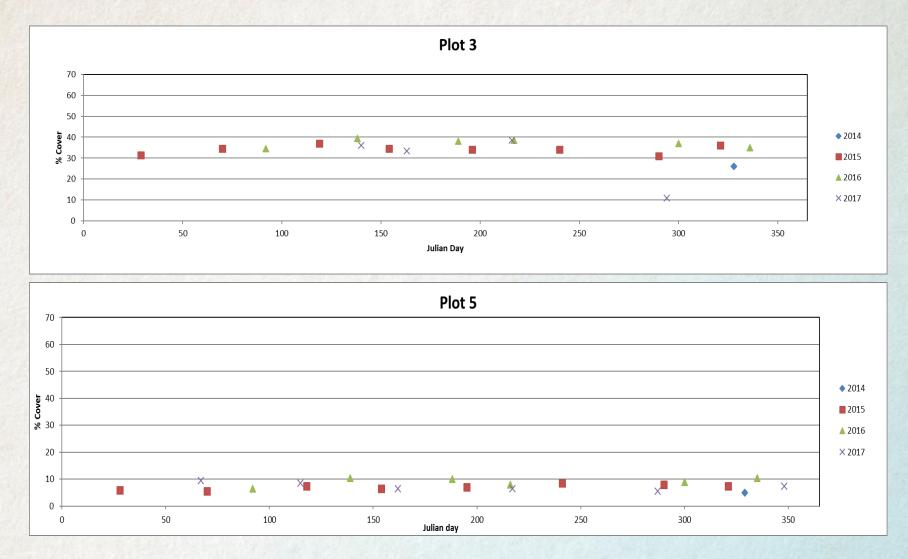


Curing



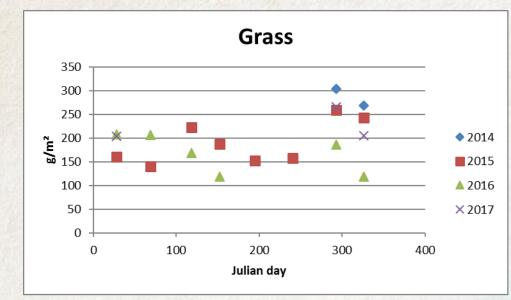
Grass types cure at different rates, Hummock Does not fully cure, annual almost cured in 120 days.

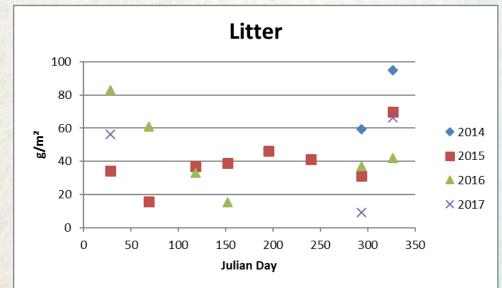
Foliage Projective Cover PFC



Little change in FPC so change in satellite information is on the ground layer i.e grass

Grass and Litter



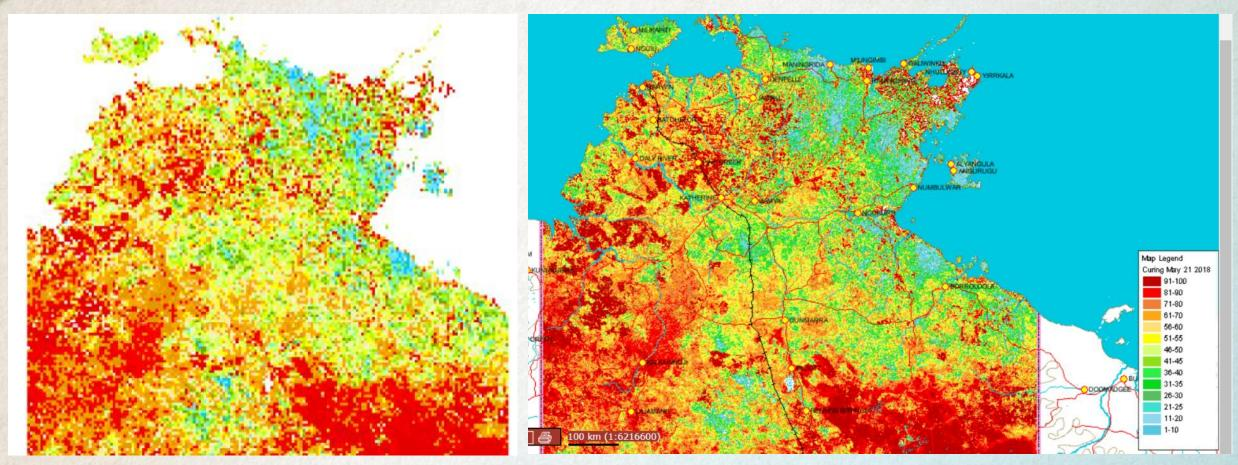


Little change in the grass fuel through the year.

Change in image related to curing not grass growth

Slightly more litter accumulation

Curing Products

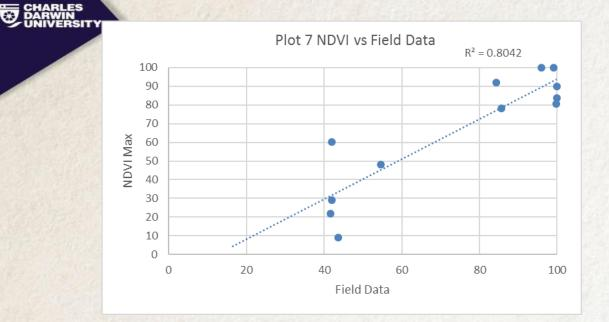


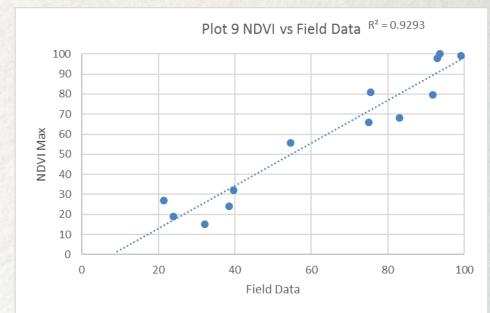
BOM use 5km for there GFDI calculations

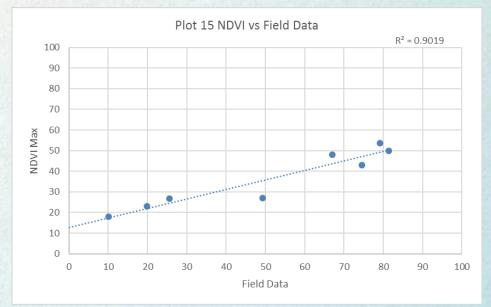
Curing product derived at 250m

Landgate 4 day max product

Field data v's Satellite Curing

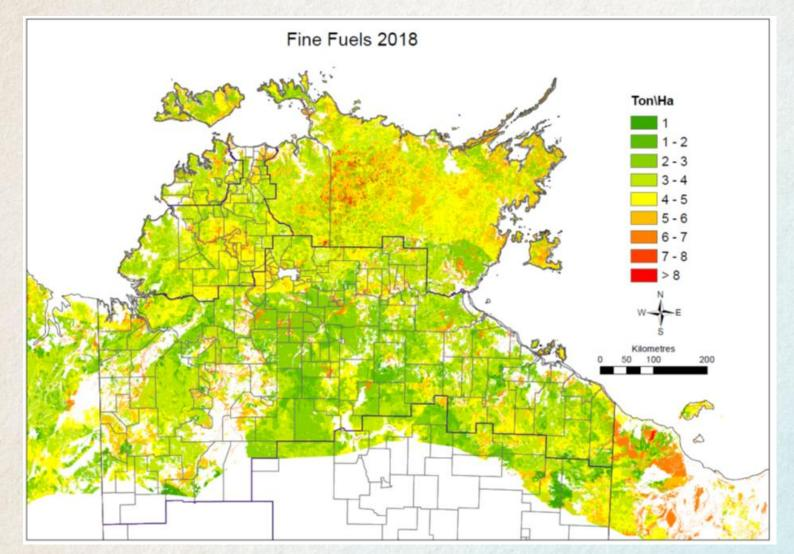






Does not work well in Hummock grasses Need to develop time series approach.

Fuel Load



Good product above 600mm rainfall in areas not heavily grazed

Does it need to be at 5km pixels