

THE AUSTRALIAN FLAMMABILITY MONITORING SYSTEM

Non-peer reviewed research proceedings from the Bushfire and Natural Hazards CRC & AFAC conference Sydney, 4 – 6 September 2017

Marta Yebra^{1,2}, Albert Van Dijk^{1,2}, Geoff Cary^{1,2}, Xingwen Quan³, Joel Rahman⁴, Zac Hatfield Dodds¹ and Pablo Rozas¹

- ¹ Australian National University
- ² Bushfire and Natural Hazards CRC
- ³ University of Electronic Science and Technology of China
- ⁴ Flow Matters Pty Ltd



THE AUSTRALIAN FLAMMABILITY MONITORING SYSTEM | REPORT NO. 289.2017

Version	Release history	Date
1.0	Initial release of document	04/09/2017



Department of Industry, **Innovation and Science**

Business **Cooperative Research Centres Programme**

All material in this document, except as identified below, is licensed under the Creative Commons Attribution-Non-Commercial 4.0 International Licence.

Material not licensed under the Creative Commons licence:

- Department of Industry, Innovation and Science logo Cooperative Research Centres Programme logo

All graphics.

All content not licenced under the Creative Commons licence is all rights reserved. Permission must be sought from the copyright owner to use this material.



Disclaimer:

The Australian National University, University of Electronic Science and Technology of China, Flow Matters Pty Ltd and the Bushfire and Natural Hazards CRC advise that the information contained in this publication comprises general statements based on scientific research. The reader is advised and needs to be aware that such information may be incomplete or unable to be used in any specific situation. No reliance or actions must therefore be made on that information without seeking prior expert professional, scientific and technical advice. To the extent permitted by law, The Australian National University, University of Electronic Science and Technology of China, Flow Matters Pty Ltd and the Bushfire and Natural Hazards CRC (including its employees and consultants) exclude all liability to any person for any consequences, including but not limited to all losses, damages, costs, expenses and any other compensation, arising directly or indirectly from using this publication (in part or in whole) and any information or material contained in it.

Publisher:

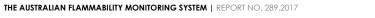
Bushfire and Natural Hazards CRC

September 2017

Citation: Yebra, M., van Dijk, A., Cary, G., Quan, X., Rahman, J., Dodds, Z. H. & Rozas, P. (2017). The Australian Flammability Monitoring System. In M. Rumsewicz (Ed.), Research Forum 2017: proceedings from the Research Forum at the Bushfire and Natural Hazards CRC & AFAC Conference. Melbourne: Bushfire and Natural Hazards CRC

TABLE OF CONTENTS

Abstract	1
Introduction	2
Methods	3
Results	4
Discussion and conclusions	
References	7





ABSTRACT

The Australian Flammability Monitoring System (AFMS) is the first, continental-scale prototype web explorer providing spatial information on current Live Fuel Moisture Content (FMC) and landscape-scale fuel flammability derived from satellite observations. The satellite observations are converted into FMC using a radiative transfer modelling inversion approach. Evaluation of the FMC estimates using 408 observations at 35 locations around Australia shows similar accuracies (r²=0.60, RMSE=39%) across the vegetation classes studied (grassland, shrubland and forest) to those derived elsewhere globally. Flammability estimates are calculated using logistic regression models relating fire occurrence to FMC. Separate prediction models were developed for grassland, shrubland and forest, obtaining performance metrics (Area Under the Curve) of 0.70, 0.78 and 0.71, respectively (where skillful predictions range between 0.5 and 1). A web-based data explorer will be available to fire and land management agencies and any other interested parties in all states and territories. The AFMS can support a range of fire management activities such as prescribed burning and pre-positioning of firefighting resources and can inform the future National Fire Danger Rating System.

The Fuel Moisture Content (FMC) of live bushfire fuel affects fire danger and fire behaviour, as it strongly influences the key components of flammability including ignitability, fire sustainability and combustibility (Anderson 1970). Spatially comprehensive and temporally frequent estimates of FMC should be a fundamental component of fire danger rating systems in support of a wide range of fire risk management and response activities, such as prescribed burning and pre-positioning firefighting resources. In recent years, there has been considerable development in the estimation of FMC from satellite imagery. These developments have mainly been in Mediterranean and temperate ecosystems in Europe (Al-Moustafa et al. 2012; García et al. 2008; Jurdao et al. 2013a; Yebra and Chuvieco 2009b), Western North (Casas et al. 2014; Hao and Qu 2007; Peterson et al. 2008) and south-eastern Australia (Caccamo et al. 2012; Nolan et al. 2016). Further research is needed to assess the full utility of FMC estimation across other fire-prone ecosystems (Yebra et al. 2013).

The conversion of FMC values into a Flammability Index (FI) can be an important additional step that facilitates the inclusion of FMC estimates into an integrated fire risk assessment system (Chuvieco et al. 2004). Research has produced several methods for this conversion based on (i) the concept of moisture of extinction, defined as the moisture threshold above which fire cannot be sustained (Chuvieco et al. 2004); (ii) critical FMC thresholds derived from empirical statistical relations between FMC and fire occurrence (Dennison and Moritz 2009; Nolan et al. 2016); and (iii) fitting a continuous logistic probability model between fire occurrence and FMC (Chuvieco et al. 2009; Jurdao et al. 2012). However, so far none of these methods has been evaluated across a region as climatologically and ecologically diverse as Australia.

Through the use of remotely sensed data, this paper aims to present the first nationalscale, pre-operational, near-real time FMC and flammability monitoring system for Australia. The overarching objective is to contribute to the development of operational tools that can assist in better resources allocation in fire protection and response and improved awareness of fire hazards to people and property.

METHODS

The methodology used to map FMC in Australia is based on previous experience in retrieving FMC in Europe using MODIS reflectance data, ancillary information on vegetation type and Radiative Transfer Model (RTM) Look up Table (LUT) inversion techniques (Jurdao et al. 2013b; Yebra and Chuvieco 2009a, b; Yebra et al. 2008). Three different LUTs that contain spectra simulated for different moisture contents and fuel types (LUTgrassland, LUTshrubland and LUTwoodland) are used as reference tables. These tables were generated using three different RTM. The leaf-level PROSPECT (Feret et al. 2008) and the canopy-level SAILH (Verhoef 1984) were coupled to simulate the spectra of grasslands and shrublands whereas PROSPECT was coupled to the canopy-level GeoSail (Huemmrich 2001) to simulate the spectra of woodlands/forest. For each MODIS reflectance pixel and date, the MODIS land cover map was used to select the reference LUT corresponding to the specific land cover class covering that pixel. All the simulated spectra from the selected LUT were compared to the spectrum of every MODIS pixel that passes the quality control test.

Existing field FMC data collected in grassland (Newnham et al. 2015), shrubland (Caccamo et al. 2012) and forest (Nolan et al. 2016) between 2004 to 2014 were used to validate the algorithm retrievals.

The FMC retrievals were used to map a dimensionless Flammability Index (FI) based on logistic regression models between fire occurrence derived from the MODIS burned area product (the binary dependent variable) and predictor variables derived from the satellite FMC estimates described above. Following Jurdao et al. (2012) we use a cumulative logistic distribution function (Eq. 1-2):

$$FI = \frac{1}{1+e^{-z}} \quad (1) \; ; \; z = a + \beta_1 x_1 + \beta_2 x_2 + \dots + \beta_n x_n \quad (2)$$

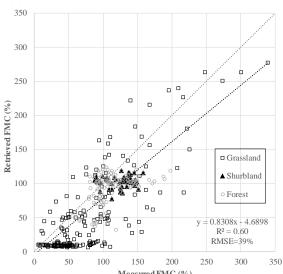
where FI is the Flammability Index (equaling the probability of fire occurrence in the training sample), a is the model intercept, $\beta_1,...,\beta_n$ are the equation coefficients, x1, x2,...,xn are the independent variables.

The training sample was constructed as a series of data pairs, in which each data pair includes (i) FMC of a pixel before burning, and (ii) the mean FMC of a representative sample of unburned pixels that is sufficiently close to represent a similar land cover class, but did not burn. Areas not affected by fires were selected from cells surrounding the burned pixels using the semi-variogram geostatistical technique (Jurdao et al., 2012).

RESULTS

A result of this study is a multitemporal FMC and flammability dataset at an 8-day resolution for the period 2001 to 2016 over Australia. The dataset is accessible at, http://dapds00.nci.org.au/thredds/catalog/ub8/au/catalog.html.

Overall, the FMC algorithm explained 60% of the measured FMC across all sites and vegetation types with an RMSE of 39% (n=374). The slope (0.83) and offset (-4.68) of the linear regression between measured and retrieved FMC (Fig. 1) suggest no significant bias in the estimates.



 $\label{eq:measured FMC (\%)} \begin{array}{c} \mathrm{Measured FMC (\%)} \\ \mathrm{FIG. 1. RETRIEVED PLOTTED AGAINST FIELD MEASURED FMC (\%) AT ALL VALIDATION SITES SYMBOLISED BY LAND COVER CLASS (GRASSLAND, SHRUBLANDS AND FOREST). \end{array}$

Three separate logistic regression models (Eq. 3-5) were fitted for grassland, shrubland and forest obtaining an area under the curve from the receiving operating characteristics curves of 0.70, 0.78 and 0.71, respectively.

Flgrassland	$= 0.18-0.01*FMC_{t-1}+0.00$				
	F№	1Cd -0.02*FMCa	(3)		
Flshrubland	= FN	5.66-0.09*FMCt-1 1Cd-0.28*FMCa	+0.005* (4)		
FI _{forest} = 1.51-0.03*FMC _{t-1} +0.02* FMC _D - 0.02*FMC _A (5)					

where FMC_{t-1} is the FMC corresponding to the 8-day period prior to the 8-day period including the fire date; FMC_D is the FMC difference between the two consecutive 8-day periods prior to the 8-day period including the fire date (FMC_{t-2} - FMC_{t-1}), representing a rate of change, and FMC_A the departure of FMC_{t-1} from the average FMC value for that period for the time series (2001-2016)

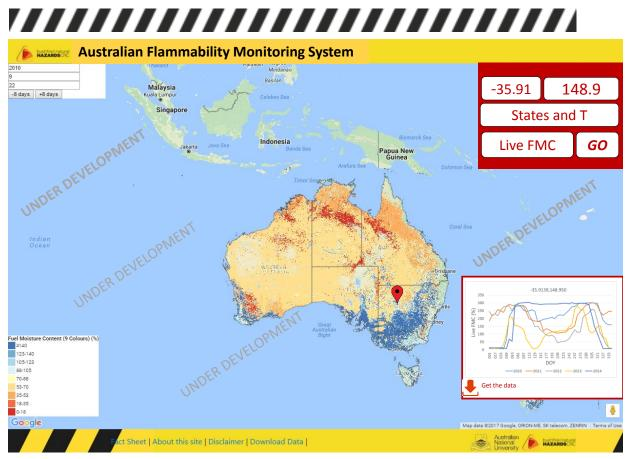


FIG. 2. A SCREEN CAPTURE OF THE AFMS WEB EXPLORER SHOWING THE CHANGE IN FMC FOR A SPECIFIC LOCATION

A prototype web explorer was built in consultation with end-users to make spatial information on FMC and FI easier and faster to access for interested users (Fig. 2). The AFMS offers advanced functions for professional users to interrogate the data and download options. It also offers the flexibility to incorporate other relevant information that might be currently available (e.g. fire weather, intensity and occurrence, soil moisture).



DISCUSSION AND CONCLUSIONS

We presented the first Australia-wide product of FMC and associate flammability based on MODIS imagery and radiative transfer model inversion. The overall accuracy of the FMC algorithm was reasonable, although a reduction of estimation error is desirable to further improve fire risk estimation and use by practitioners. FMC was converted into a flammability index using logistic regression models. The advantage of these models is that they offer the possibility of predicting fires one week before the beginning of the event. The long-term objective is to integrate FMC with other key fuel structural properties and fire weather into fire propagation models, to derive more reliable estimates of flammability and rate of spread for local conditions.

REFERENCES

- 1. Al-Moustafa, T., Armitage, R.P., & Danson, F.M. (2012). Mapping fuel moisture content in upland vegetation using airborne hyperspectral imagery. *Remote Sensing of Environment*, *127*, 74-83
- 2. Anderson, H.E. (1970). Forest fuel ignitibility. Fire Technology, 6, 312-319
- Caccamo, G., Chisholm, L.A., Bradstock, R.A., Puotinen, M.L., & Pippen, B.G. (2012). Monitoring live fuel moisture content of heathland, shrubland and sclerophyll forest in south-eastern Australia using MODIS data. *International Journal Of Wildland Fire*, 21, 257-269
- 4. Casas, A., Riaño, D., Ustin, S.L., Dennison, P., & Salas, J. (2014). Estimation of water-related biochemical and biophysical vegetation properties using multitemporal airborne hyperspectral data and its comparison to MODIS spectral response. *Remote Sensing of Environment*, *148*, 28-41
- 5. Chuvieco, E., Aguado, I., & Dimitrakopoulos, A.P. (2004). Conversion of fuel moisture content values to ignition potential for integrated fire danger assessment. *Canadian Journal of Forest Research-Revue Canadienne De Recherche Forestiere*, 34, 2284-2293
- 6. Chuvieco, E., Gonzalez, I., Verdu, F., Aguado, I., & Yebra, M. (2009). Prediction of fire occurrence from live fuel moisture content measurements in a Mediterranean ecosystem. *International Journal Of Wildland Fire*, *18*, 430-441
- 7. Dennison, P.E., & Moritz, M.A. (2009). Critical live fuel moisture in chaparral ecosystems: a threshold for fire activity and its relationship to antecedent precipitation. *International Journal Of Wildland Fire, 18*, 1021-1027
- 8. Feret, J.B., Francois, C., Asner, G.P., Gitelson, A.A., Martin, R.E., Bidel, L.P.R., Ustin, S.L., le Maire, G., & Jacquemoud, S. (2008). PROSPECT-4 and 5: Advances in the leaf optical properties model separating photosynthetic pigments. *Remote Sensing of Environment*, *112*, 3030-3043
- 9. García, M., Chuvieco, E., Nieto, H., & Aguado, I. (2008). Combining AVHRR and meteorological data for estimating live fuel moisture content. *Remote Sensing of Environment*, *112*, 3618-3627
- Hao, X.J., & Qu, J.J. (2007). Retrieval of real-time live fuel moisture content using MODIS measurements. *Remote Sensing of Environment*, 108, 130-137
- 11. Huemmrich, K.F. (2001). The GeoSail model: a simple addition to the SAIL model to describe discontinuous canopy reflectance. *Remote Sensing of Environment*, 75, 423-431
- 12. Jurdao, S., Chuvieco, E., & Arevalillo, J.M. (2012). Modelling Fire Ignition Probability from Satellite Estimates of Live Fuel Moisture Content. *Fire Ecology*, *8*, 77-97
- 13. Jurdao, S., Yebra, M., & Chuvieco, E. (2013a). Live Fuel Moisture Content Derived from Remote Sensing Estimates in Temperate Shrublands and Grasslands. In, *Earthzine*
- 14. Jurdao, S., Yebra, M., Guerschman, J.P., & Chuvieco, E. (2013b). Regional estimation of woodland moisture content by inverting Radiative Transfer Models. *Remote Sensing of Environment*, *132*, 59-70
- Newnham, G.J., Blanchi, R., Leonard, J., Opie, K., & Siggins, A. (2015). Bushfire Decision Support Toolbox Radiant Heat Flux Modelling: Case Study Three, 2013 Springwood Fire, New South Wales. In: CSIRO report to the Bushfire CRC
- Nolan, R.H., Boer, M.M., Resco de Dios, V., Caccamo, G., & Bradstock, R.A. (2016). Large-scale, dynamic transformations in fuel moisture drive wildfire activity across southeastern Australia. *Geophysical Research Letters*, 43, 4229-4238
- 17. Peterson, S.H., Roberts, D.A., & Dennison, P.E. (2008). Mapping live fuel moisture with MODIS data: A multiple regression approach. *Remote Sensing of Environment*, 112, 4272-4284
- Verhoef, W. (1984). Light-Scattering by Leaf Layers with Application to Canopy Reflectance Modeling the Sail Model. *Remote Sensing of Environment*, 16, 125-141
- 19. Yebra, M., & Chuvieco, E. (2009a). Generation of a Species-Specific Look-Up Table for Fuel Moisture Content Assessment. *Ieee Journal Of Selected Topics In Applied Earth Observations And Remote Sensing*, 2, 21-26
- Yebra, M., & Chuvieco, E. (2009b). Linking ecological information and radiative transfer models to estimate fuel moisture content in the Mediterranean region of Spain: Solving the ill-posed inverse problem. *Remote Sensing of Environment*, 113, 2403-2411
- 21. Yebra, M., Chuvieco, E., & Riano, D. (2008). Estimation of live fuel moisture content from MODIS images for fire risk assessment. *Agricultural And Forest Meteorology*, *148*, 523-536
- Yebra, M., Dennison, P.E., Chuvieco, E., Riano, D., Zylstra, P., Hunt, E.R., Danson, F.M., Qi, Y., & Jurdao, S. (2013). A global review of remote sensing of live fuel moisture content for fire danger assessment: Moving towards operational products. *Remote Sensing of Environment*, 136, 455-468