

RESEARCH DRIVING CHANGE SHOWCASE 2017 Adelaide

Towards a safer built environment

Mark Edwards – Session Chair Geoscience Australia, Canberra, ACT



























































CLUSTER PROJECTS

- 1) Natural Hazards Exposure Information Framework (GA)
- 2) Enhancing Resilience Of Critical Road Infrastructures (RMIT)
- 3) Improving the Resilience of Existing Housing to Severe Wind Events (JCU)
- 4) Cost-effective Mitigation Strategy Development For Building Related Flood Risk (GA)
- 5) Cost-effective Mitigation Strategy Development For Building Related Earthquake Risk (University of Adelaide



ELLIOTT SIMMONS, NSW STATE EMERGENCY SERVICE, END-USER



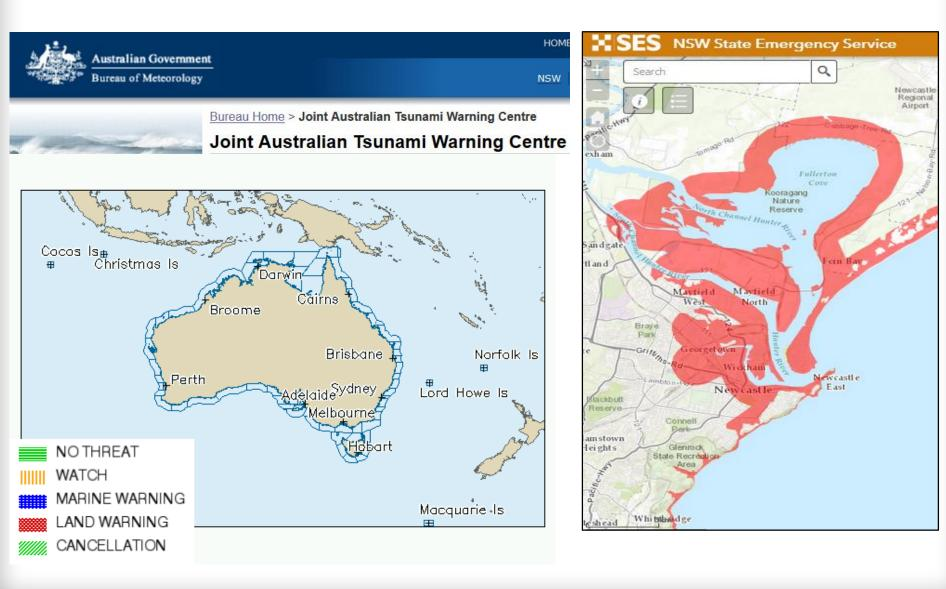


Table 6: Possible Vulnerable Population in NSW (2011 census) within 1km of coast and below the 10m contour height (AHD).

	Total Population	Dwellings	No Vehicle at Dwelling	Schools / Childcare Centres	School Age Children (Pre to High School)	Public / Private Hospitals	Aged Care / Nursing Homes	Age >= 85	Caravan Park / Camping Grounds
Northern Rivers	23649	9526	675	24	3565	2	6	570	33
Mid North Coast	29395	12436	1215	17	4225	0	0	814	60
Hunter	46818	19112	2165	25	6257	3	6	1541	48
Lord Howe Island	360	129	22	0	36	1	0	8	0
Metropolitan	104616	42796	8570	84	10434	1	4	2284	9
Illawarra	38588	15649	2132	26	5402	0	6	1119	48
South Coast	10767	4436	358	10	1505	0	1	489	47
NSW Total	254193	104084	15137	186	31424	7	23	6825	245

Note: Figures quoted are approximate. There may be areas impacted that are adjacent to tidal rivers or estuaries further than 1km from the coast.

Flood Evacuation Order



North West SES Region Headquarters

418 Frome St

Moree NSW 2400

Telephone: (02) 6757 9250 Fax: (02) 67572980

Issued Thursday 2 February 2012 at 11:30pm Email:nwr.ops@ses.nsw.gov.au

Radio stations are asked to immediately broadcast this message and repeat it.

Use of the Standard Emergency Warning Signal (SEWS) with this message is authorized.

Flood Evacuation Order North Moree, Yarraman, <u>Gwydirville</u> and <u>Bendygleet</u>

Authorised By: James McTavish Incident Controller

As a result of ongoing heavy rainfall the predicted flood level by the Bureau of Meteorology on the <u>Methi</u> River at Moree will exceed 9.5 metres around 3pm Thursday afternoon with major flooding, and peak near 10.3 metres around 9am Friday morning. Businesses should also prepare for inundation of the main street.

The State Emergency Service is directing residents within the nominated areas to evacuate to South Moree within the next 6 hours. The Geoffrey Hunter Bridge on Frome Street in Moree is expected to be cut this afternoon (Thursday 2 February).

Do not delay your evacuation. Roads will be congested or closed. You could become trapped and need rescue. Remaining in flooded areas is dangerous and may place your life at risk.

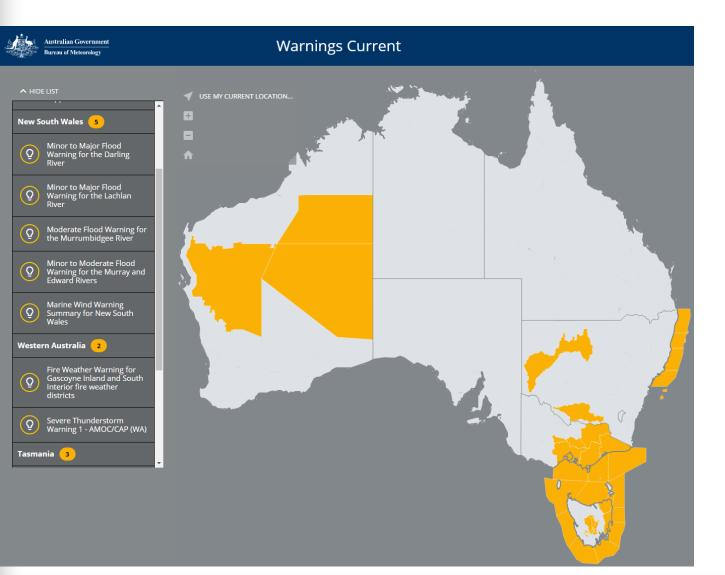
In the first instance go to friends or relatives. Alternatively, a registration centre will be established at the Moree Town Hall, <u>Balo</u> Street from where you will be directed to evacuation centre will be established at the PCYC in South Moree, where temporary accommodation and other help will be provided.

If you don't have a car, buses may operate where possible on normal routes. Special transport may also be provided on request if necessary at the registration point.

As you evacuate you should:


- · Take your important documents, mementos and photos
- Take your spare clothing and medicines
- · If possible, check to see if your neighbours need help
- Turn off the electricity and gas
- Don't walk ride or drive through floodwater
- · Continue to listen to a local radio station for updates

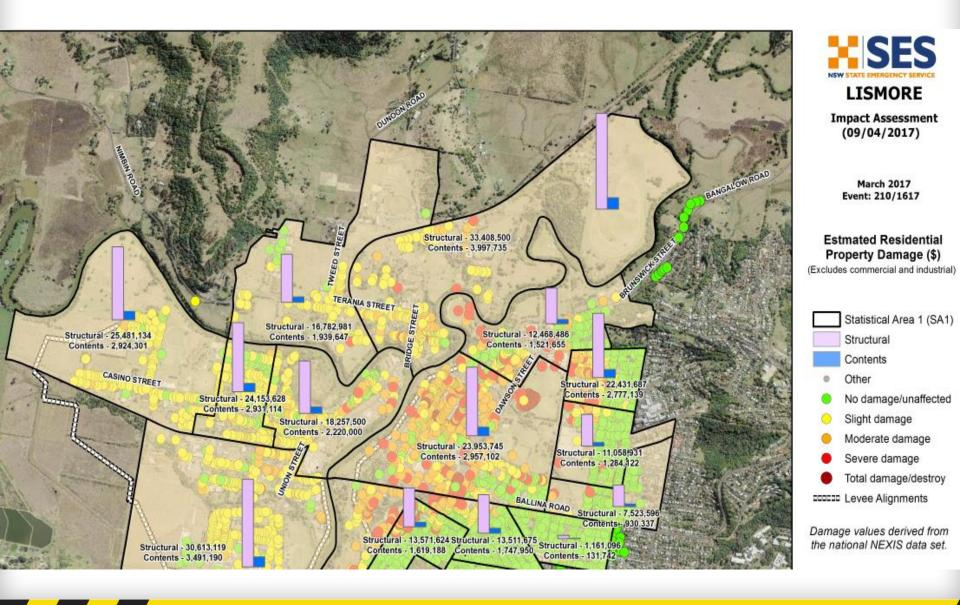






National Damage Assessment Data Set and Dictionary for Phase 2 Assessments





PAUL MARTIN, CEO YORK SHIRE COUNCIL, WA



YORK, WA'S FIRST INLAND TOWN























Cyclone Resilience through Academic and Industry Partnership




Jon Harwood, Suncorp

PHASE I: CLAIMS ANALYSIS (CTS + SUNCORP)

CYCLONE YASI (2011)

Mainland: Cat. 4 (BOM) 240 km/h peak gust





SKYLIGHTS WATERFALL AND NDOOR







Water Ingress Failures (Age independent)







Auxiliary Items and Maintenance (Age independent)



RC here



Key Findings and Recommendations

- » Pre-code housing at relatively > risk of structural damage
- » Modern housing still vulnerable
- » Minor damages independent of housing age (high frequency)

Recommendations for Mitigation (Existing housing)

- 1. Structural roof upgrading
- 2. Opening (i.e. windows, doors, etc.) protection upgrading
- 3. Community education/outreach

Phase II - Cost Benefit Analysis

- » Partnered with CTS and Urbis Consulting
- » Simple low cost mitigation can pay for itself after just one cyclone
- » This work vital for providing evidence base for policy makers

MITIGATION OPTION	COST PER HOUSEHOLD	TOTAL BENEFIT PER HOUSEHOLD**	BCR	PAYBACK PERIOD***
Community awareness campaign*	\$55 - \$136	\$440-\$820	3.2 – 14.8	<1-6 years
Opening protection – self installed (Low cost scenario)	\$1,660	\$1,990-\$6,400	1.2 – 3.9	4 – 21 years
Roofing option – strapping only (Low cost scenario)	\$3,000	\$12,900-\$38,800	4.3 – 12.9	2 - 4 years
Roofing option – over-batten system (Medium cost scenario)	\$12,000	\$13,500-\$39,400	1.1 – 3.3	5 – 37 years

32

CYCLONE RESILIENCE BENEFIT

Key points of vulnerability as basis for question structure



Size of the benefit depends on:

- Roof upgrades largest driver of benefit as largest structural vulnerability addressed
- Location of home largest potential benefits go to mitigation in the most cyclone prone areas
- Age of home work done to pre 1980s properties will see largest benefits



How do we get homeowners to invest in mitigation?

14



Building community cyclone resilience through academic and industry partnership

15



MARK EDWARDS, GEOSCIENCE AUSTRALIA










Standard ties




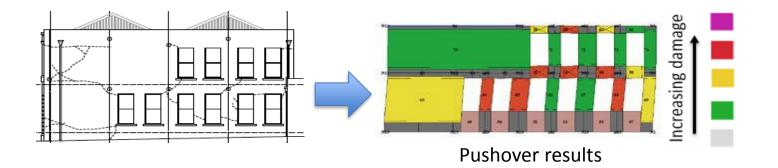
Helifix anchors



Foam infill/strips







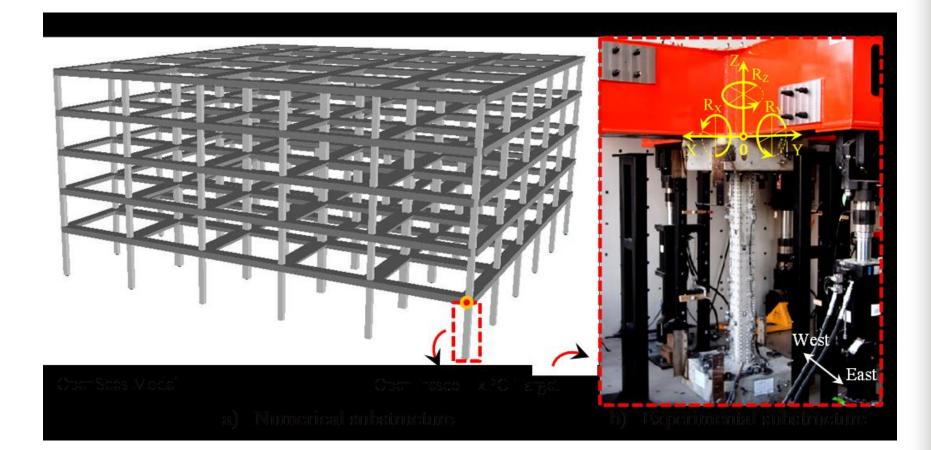


















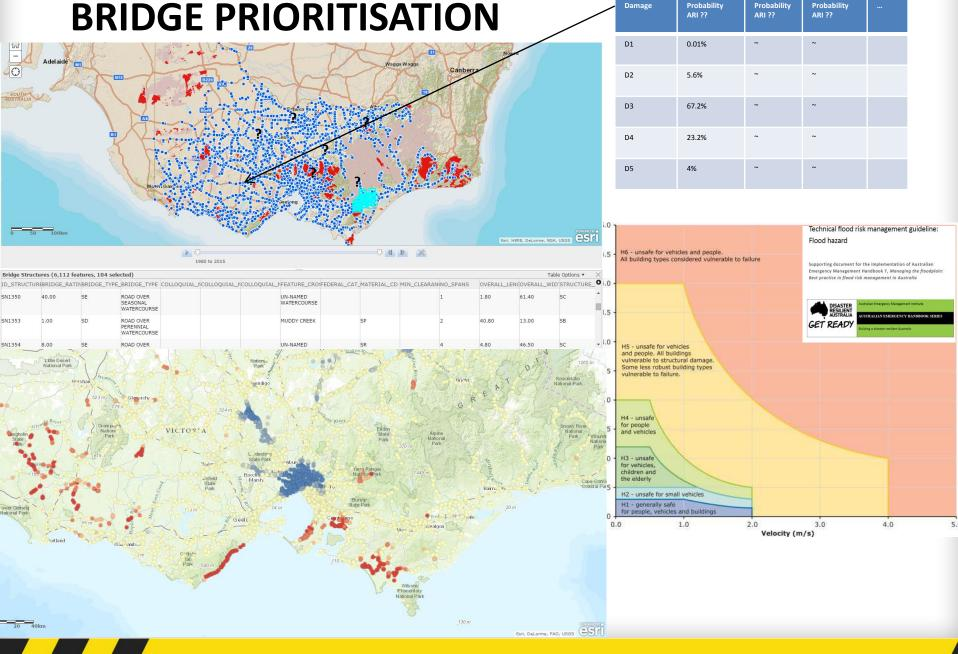
Mitigation Earthquake





Mitigation Flood





BRIDGE PRIORITISATION

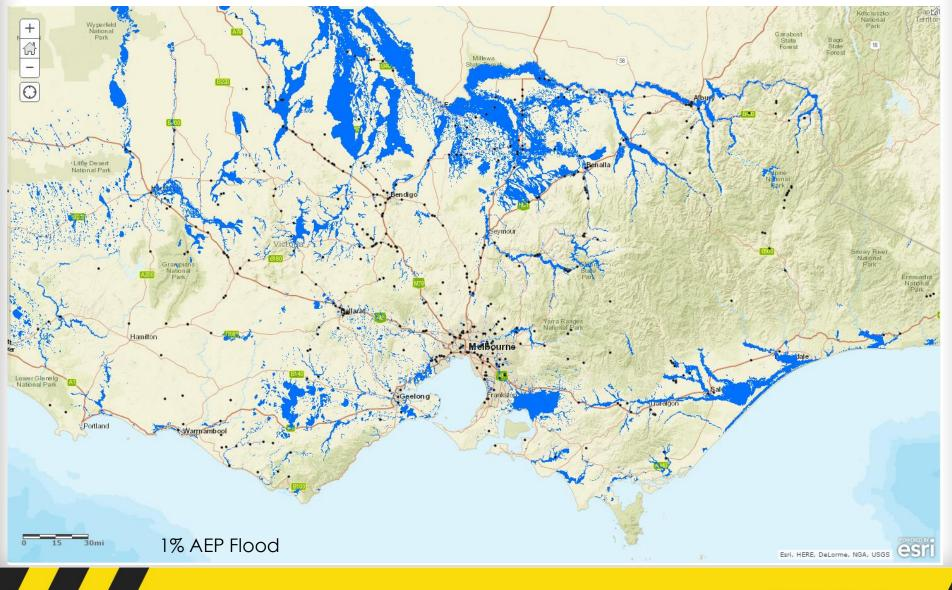


Mitigation Severe Wind





GIS INTEGRATION FOR CRTICAL BRIDGE VULNERABILITY









Mitigation Earthquake