#### **Bushfire and Natural Hazards Cooperative Research Centre**

**<u>Cluster:</u>** Prescribed Burning and Catchment Management

Lead End User Representative: Naomi Stephens aka Felipe Aires (NSW Parks)

**<u>Project:</u>** Savanna Fire Management and Bushfire and Natural Hazard

Scenario Planning for North Australia

Project Leader: Adjunct Professor Dr Jeremy Russell-Smith

#### **Researcher:**

Dr Andrew Edwards
Research Fellow (Bushfires)
DCBR /REIL / CDU

#### **Researcher:**

Dr Samantha Setterfield Associate Professor UWA

#### **Researcher:**

Dr Natalie Rossiter-Rachor Research Ass./Postdoc. Fellow RIEL / CDU









Everyone has an issue with fire at one time or another.

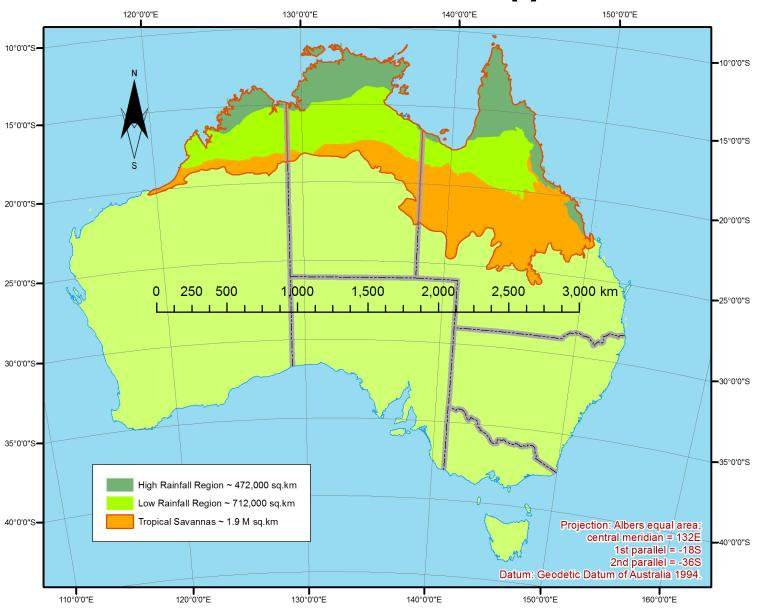


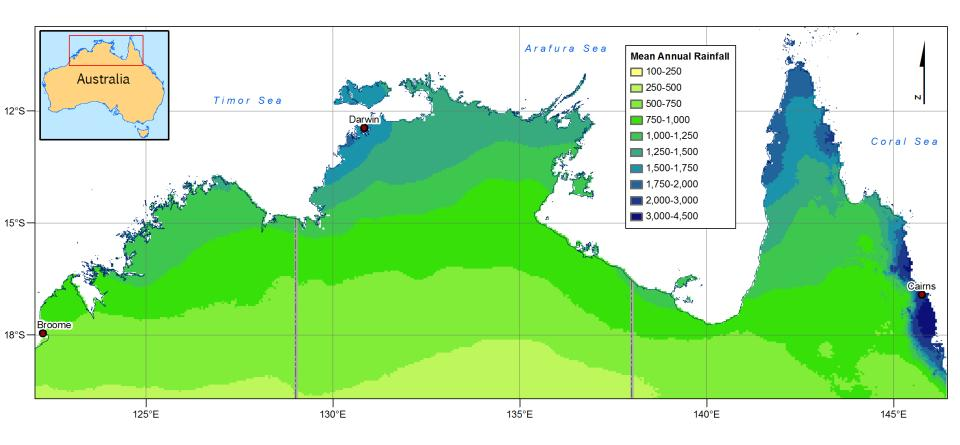
# Prescribed Burning in the Early Dry Season



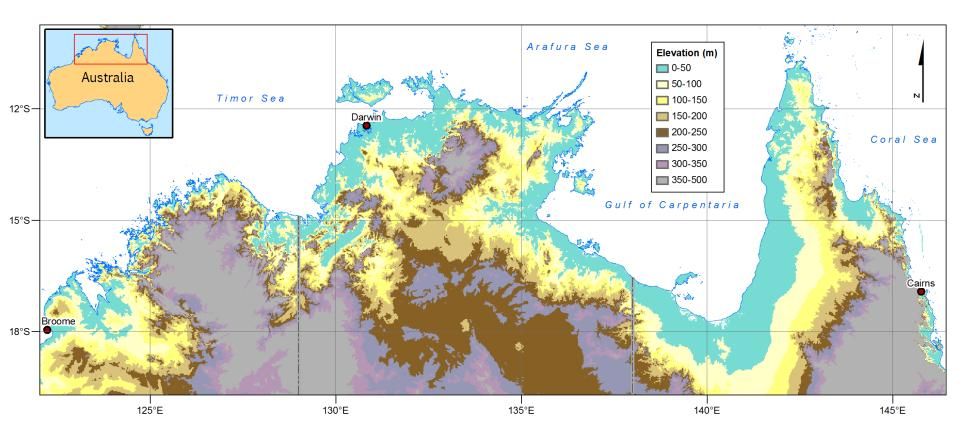




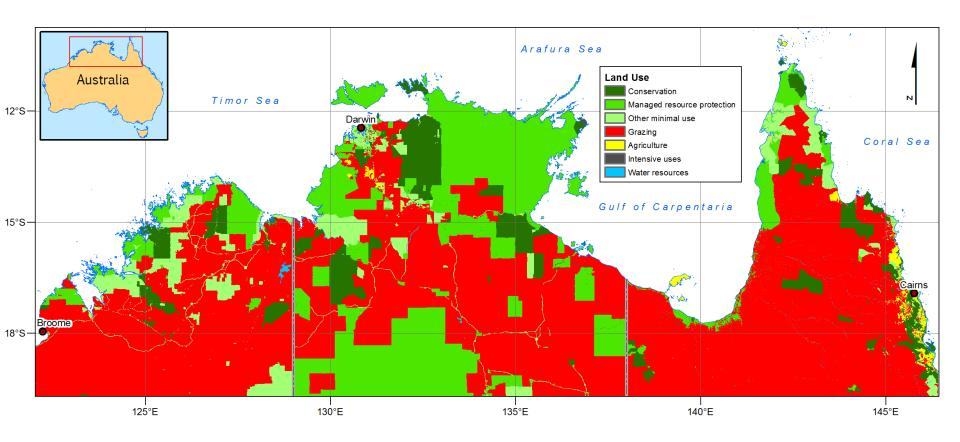




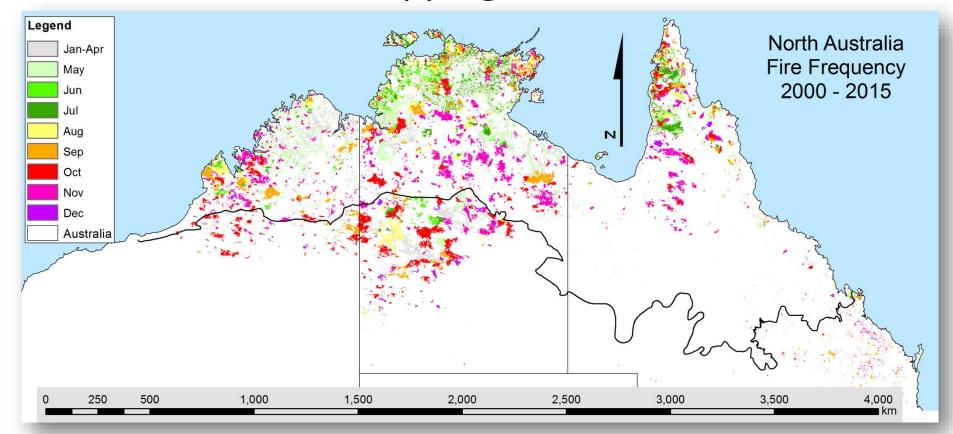
#### Develop the north...



"...yeah well, you better bring your soils with you."

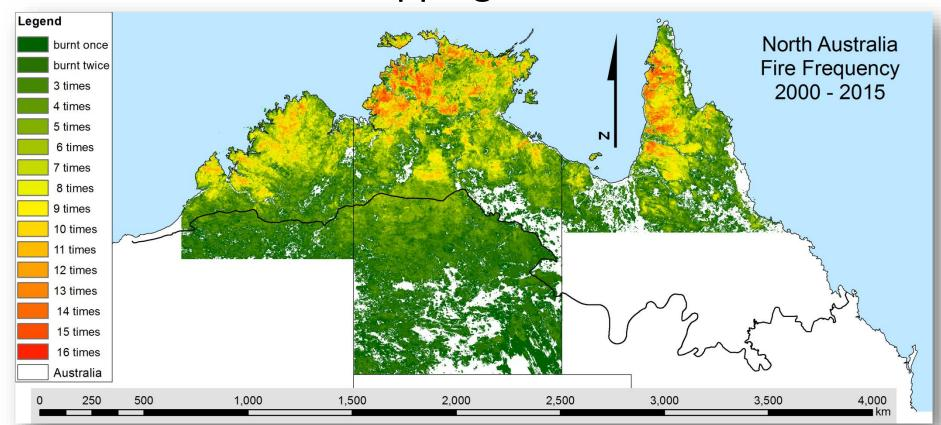


- Developing Risk Management Tools
  - Fire Mapping

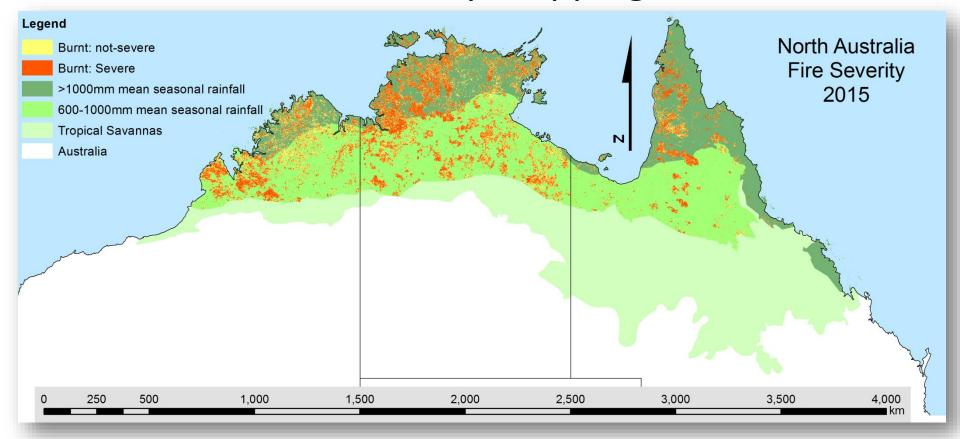


Developing Risk Management Tools

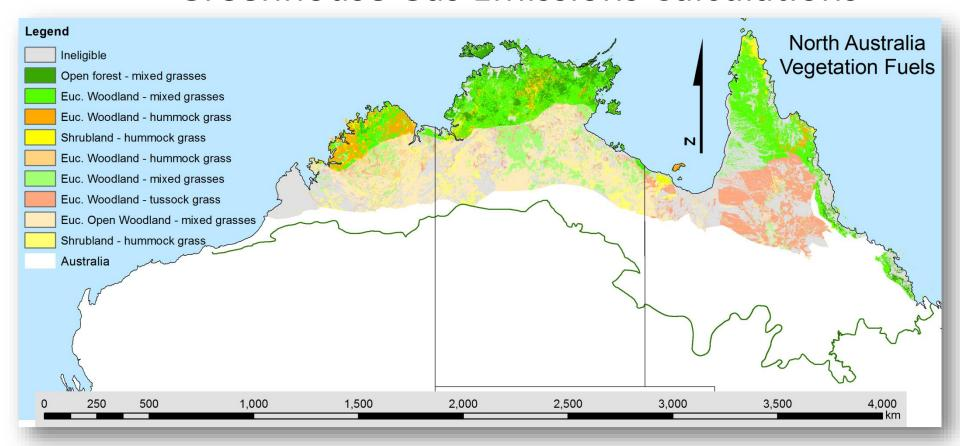
- Fire Mapping



- Developing Risk Management Tools
  - Fire severity Mapping

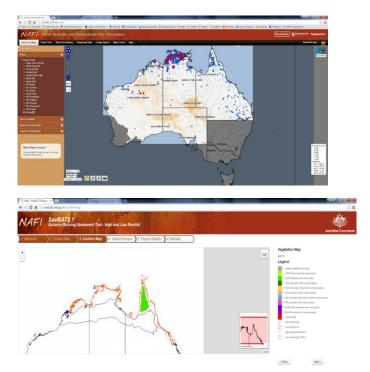


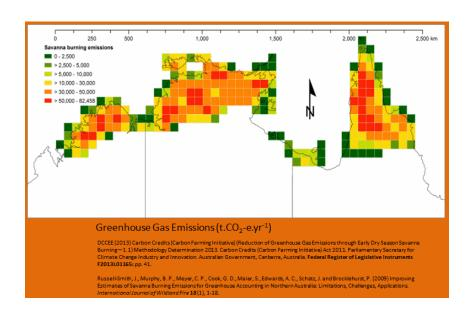
- Developing Risk Management Tools
  - Greenhouse Gas Emissions Calculations



# Broader activities of the group that B&NHCRC Research

- North Australia Fire Information (NAFI)
- Savanna Burning Abatement Tool (SavBAT)
- Environmental Risk Modelling



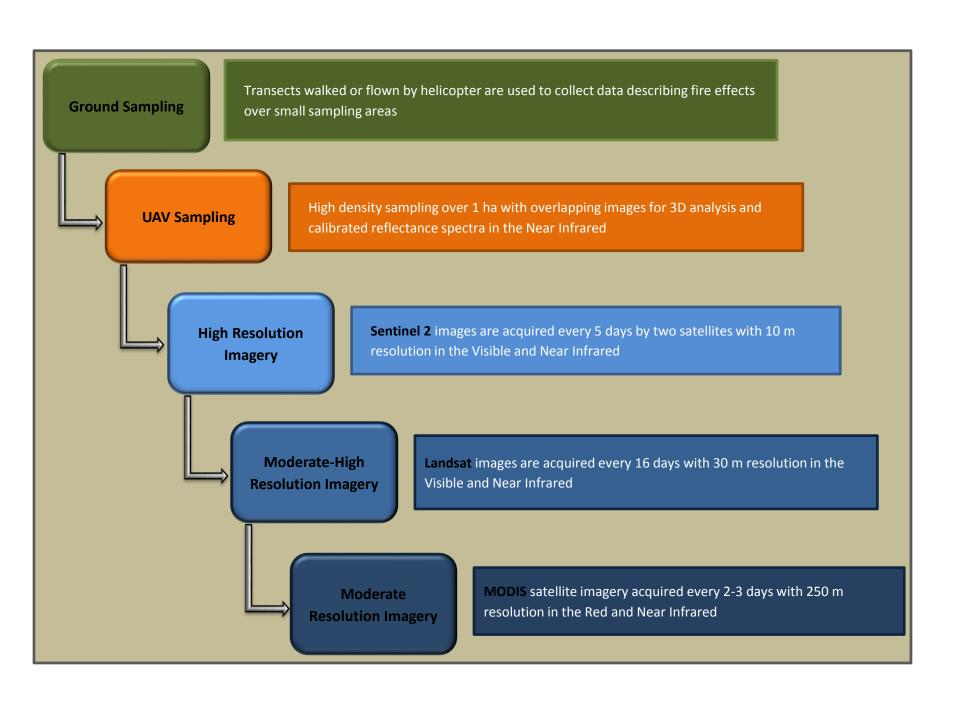


## Research Agenda Items

- 1. Satellite replacement research
- a. MODIS satellite has passed use-by date
- b. NAFI fire mapping all derived from MODIS
- c. Working with Landgate to replace MODIS with VIIRS
- d. However, ongoing research required with new satellites such as Sentinel-2

## Research Agenda Items

- 2. Improving Mapping Accuracy
- a. Scale disparity between MODIS and ground observations used for validation
- b. Propose to use UAV and other high to moderate resolution imagery to calibrate lower resolution imagery such as MODIS

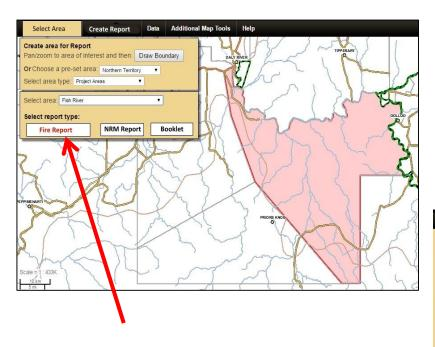


# Research Agenda Items

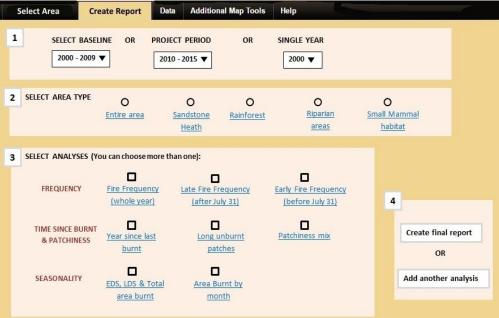
#### 3. Fire Reports


- a. Savanna wide reporting system
- b. Rudimentary → → → Sophisticated reporting
- c. KLC, KNP and others have derived a set of Monitoring and Reporting measures.
- d. We currently do the analyses
- e. Preferable if the analyses were standardised
  - we're already using a standard dataset

# Savanna Monitoring & Evaluation Reporting Framework (SMERF)









#### Improved fire management example...

