

Bureau of Meteorology Meteye and Spatial Fire Weather Services

30th June 2015

Robin Hicks

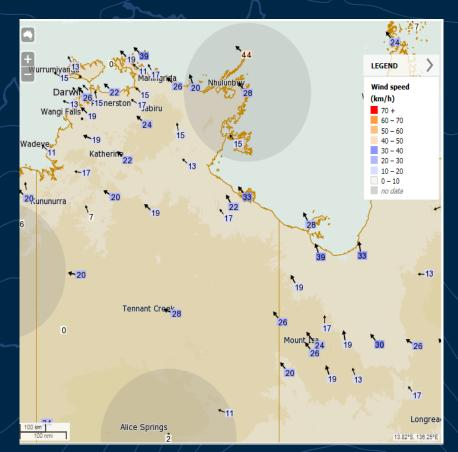
Email r.hicks @bom.gov.au



Spatial Products now available across Australia

Meteye

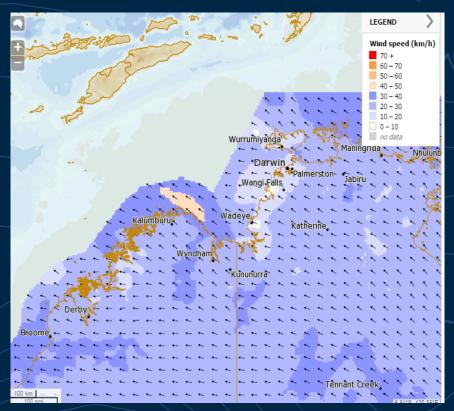
- Current Conditions
- Forecasts for up to seven days for Wind, Temperature, Humidity, Rainfall, Storms and Wave information at 6km resolution
- http://www.bom.gov.au/australia/m eteye/

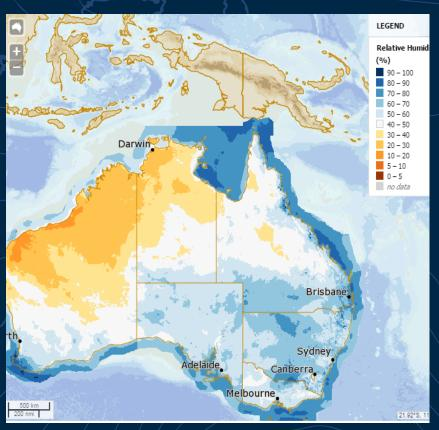




Meteye



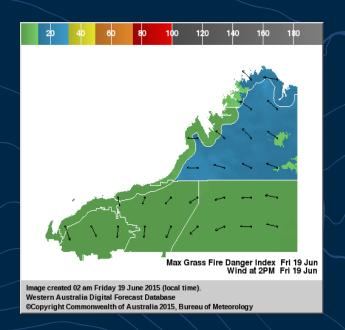


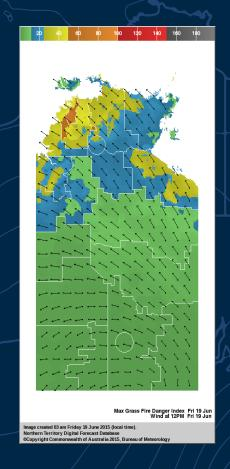


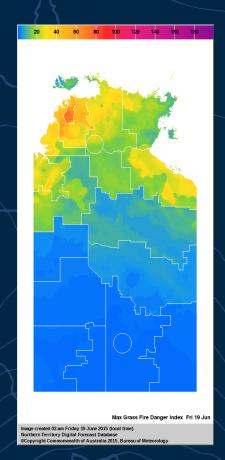


Spatial Fire Weather Forecasts

Maximum GFDI forecasts for up to 4 days









Improved mapping of fuel variables

Available for Curing, fuel load, Drought Factor. Limitations and assumptions are more visible when depicted as a map.





Questions?

Industrial action is occurring at the Bureau of Meteorology in protest against the lack of a new Enterprise Agreement to replace the previous agreement that was supposed to expire in June 2014. Bureau management blames the lack of an offer on the Australian Public Service Commission's tough bargaining framework, but we do not believe that management is sincerely acting in the interests of its employees. Please support us as we campaign for a new and fair agreement.