

The practice of prescribed burning: whose risk are we measuring?

Dr Adam Leavesley, ACT Parks and Conservation Service

National Fire Fuels Science Webinar 20 May 2020

The practice of hazard reduction: what are the potentials and limitations?



ACT GOVERNMENT

The Practice of Prescribed
Burning: Potentials and
Limitations

Adam Leavesley
ACT Parks and Conservation Service







I'M GOING TO TALK ABOUT:

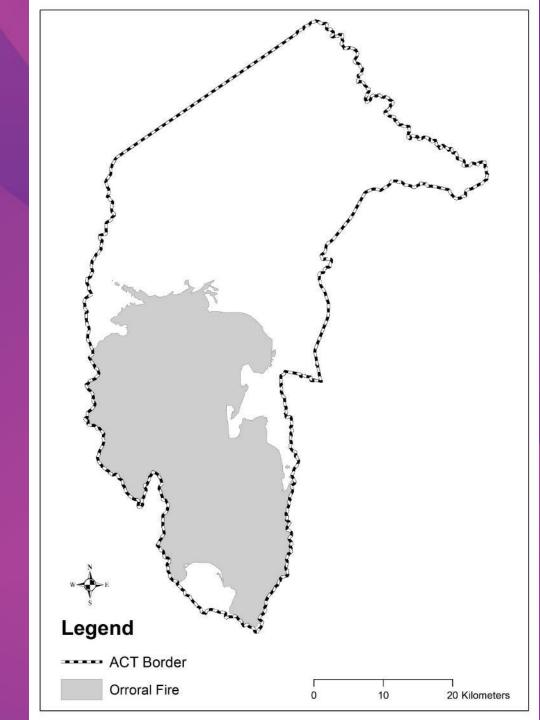
Orroral Fire, Jan-Feb 2020

- Prescribed burns and fire suppression
- Landscape fire effects





- 27 January 9 February 2020
- Extent ~90,000ha
- Burnt national park and water catchment
- Rain assisted control





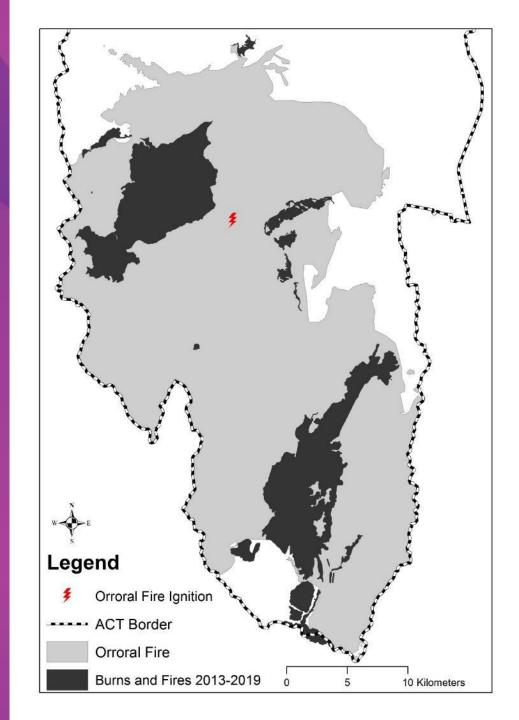
- 27 January 9 February 2020
- Extent ~90,000ha

In the period 2013-2019

- 13 prescribed burns (191-6033ha)
- 3 bushfires (3-42ha)

The prescribed burns reduced:

- extent and severity of the fire
- landscape environment impacts





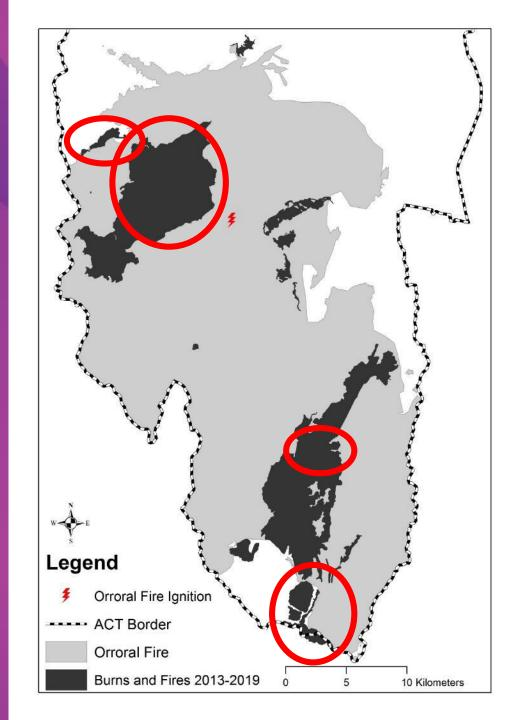
- 27 January 9 February 2020
- Extent ~90,000ha

In the period 2013-2019

- 13 prescribed burns (191-6033ha)
- 3 bushfires (3-42ha)

The prescribed burns reduced:

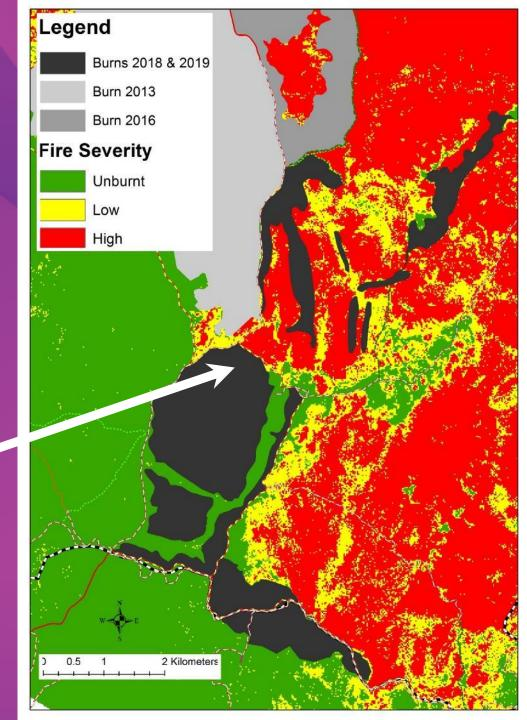
- extent and severity of the fire
- landscape environment impacts





POTTERS HILL BURN, 2018







North side of fire trail; burnt by bushfire in 2003; consumption of the canopy.

South side of fire trail, prescribed burnt in 2018, fire self-extinguished within a few metres.





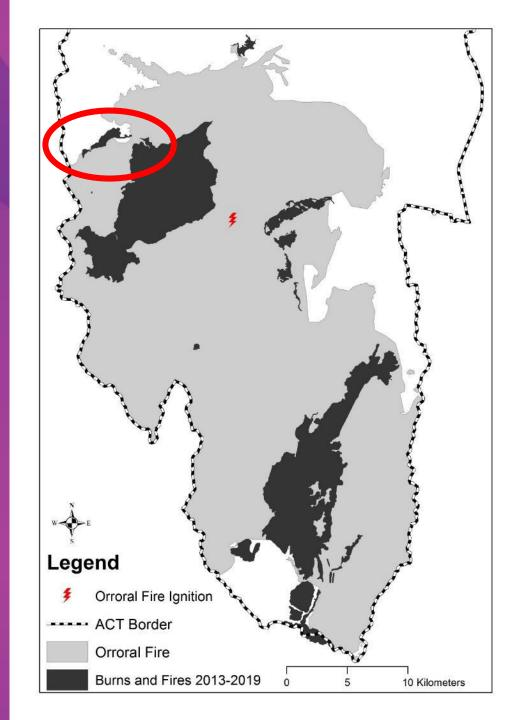
- 27 January 9 February 2020
- Extent ~90,000ha

In the period 2013-2019

- 13 prescribed burns (191-6033ha)
- 3 bushfires (3-42ha)

The prescribed burns reduced:

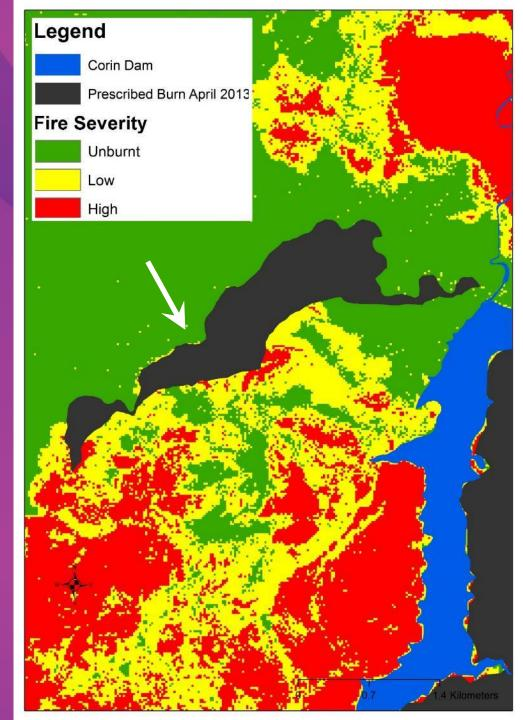
- extent and severity of the fire
- landscape environment impacts





STOCKYARD SPUR BURN, 2013



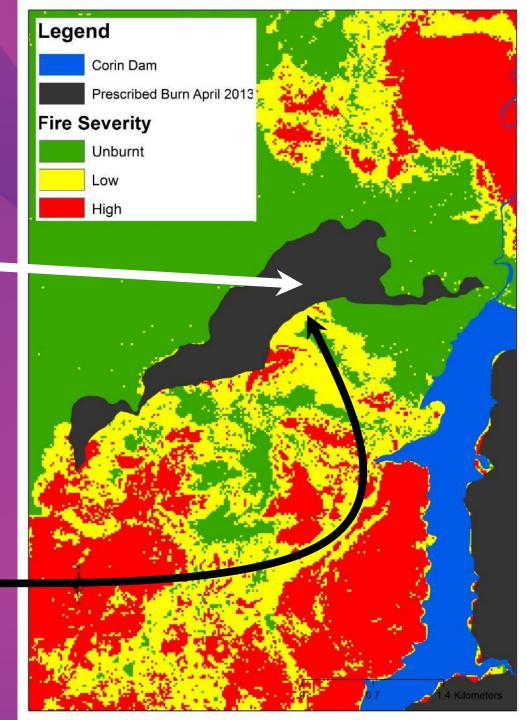


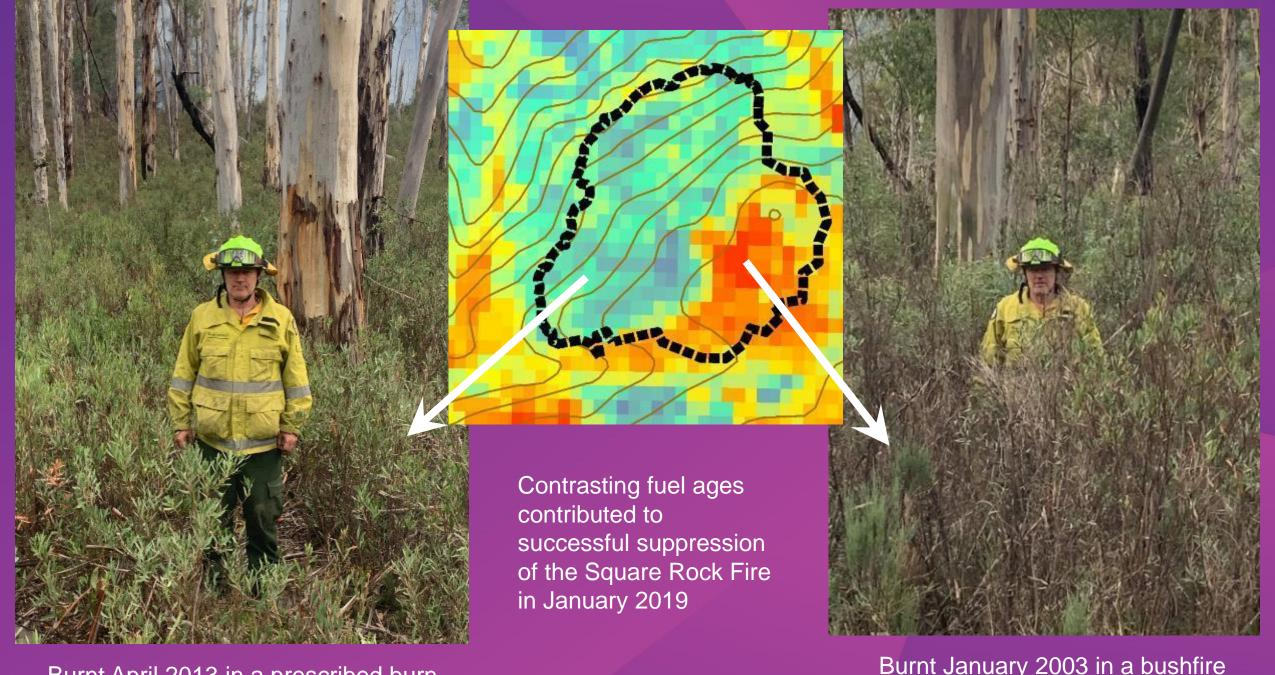


Burnt 2013



Burnt 2003



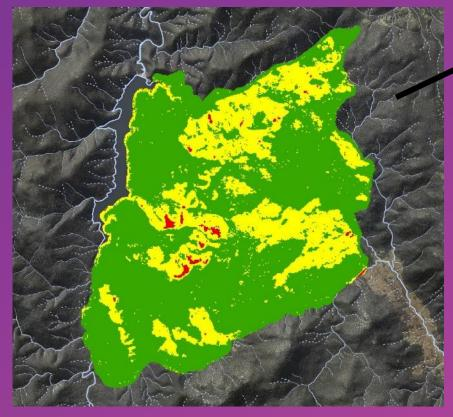


Burnt April 2013 in a prescribed burn

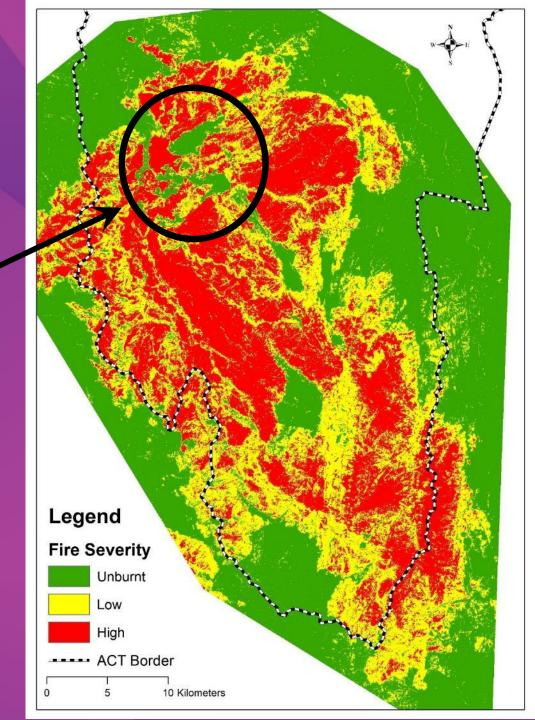
Burnt January 2003 in a bushfire



SMOKERS TRAIL BURN 2019



Fire severity map, Smokers Trail Burn, 2019








Smokers Trail prescribed burn, burnt 2019



SMOKERS TRAIL BURN 2019



Linescan, 2 February 2020

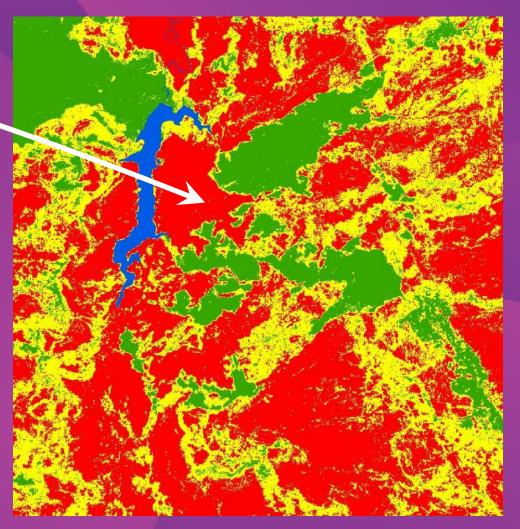


Fire severity map, 2020





Photo of the Smokers Trail Burn

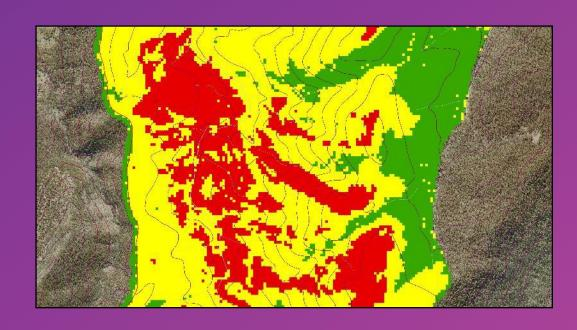


Fire severity map, 2020



BRANDY FLAT BURN 2016





Fire severity map, 2016

Fire severity map, 2020



PRESCRIBED BURNING

- Reduced the extent and severity of the Orroral fire.
- Reduced the landscape environmental impacts.

A big thanks to my ACT Parks colleagues who skilfully implement the prescribed burning program and turn out when there's a fire.



