



Bureau of Meteorology





Fire weather and prototype fire danger ratings for the Gell River fire, Tasmania

Paul Fox-Hughes

27 August 2019

Stuart Matthews, Chris Collins, Saskia Grootemaat, Jennifer Hollis,

Alex Holmes, Belinda Kenny, John Runcie, Sam Sauvage





- Gell River fire occurrence
- Description of meteorology
- AFDRS and its application
- Limitations and prospects



Image courtesy State of Tasmania

Gell River fire


Tas fires 2018-19: 210,000-odd ha, 126 fires

Gell River: 35,000 ha, 607 km boundary



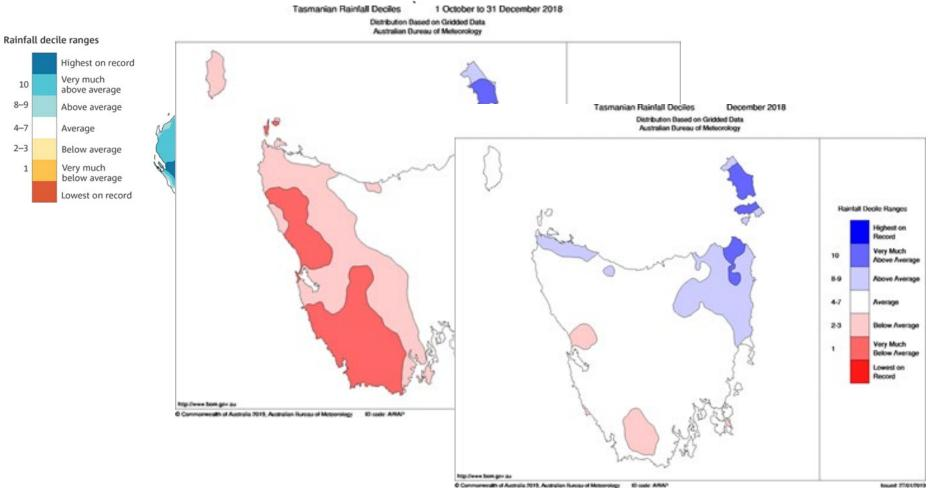
natural values threatened communities threatened major transmission infrastructure plantation impacts

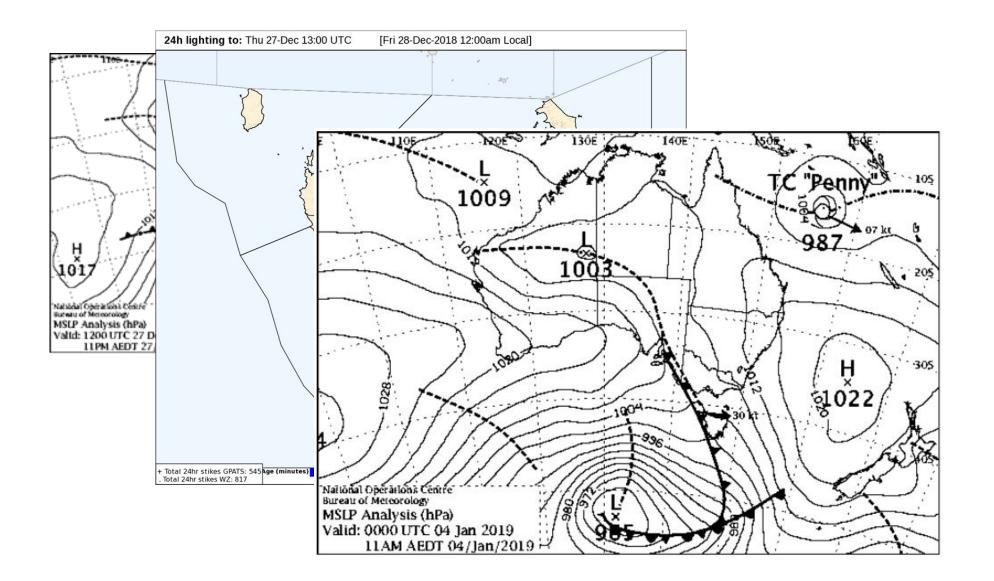




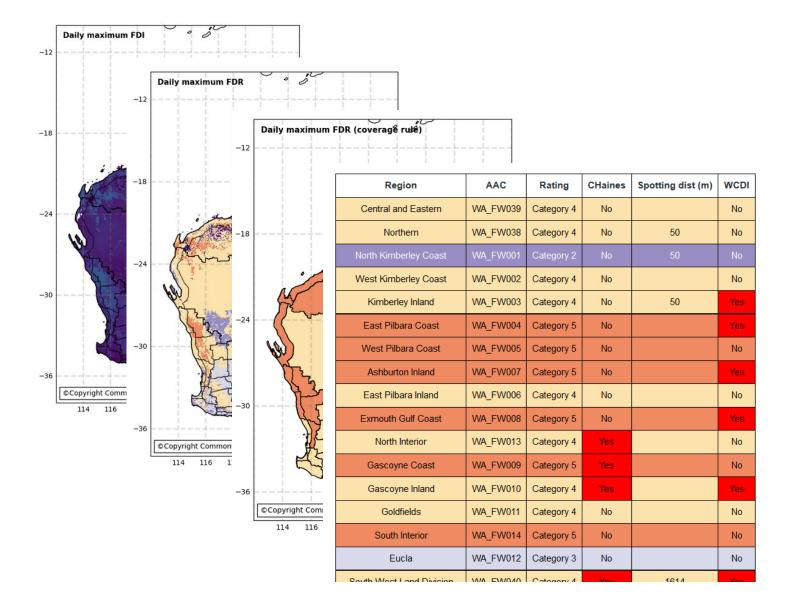
Himawari-8 image from 4 January 2019

Weather effects on fire

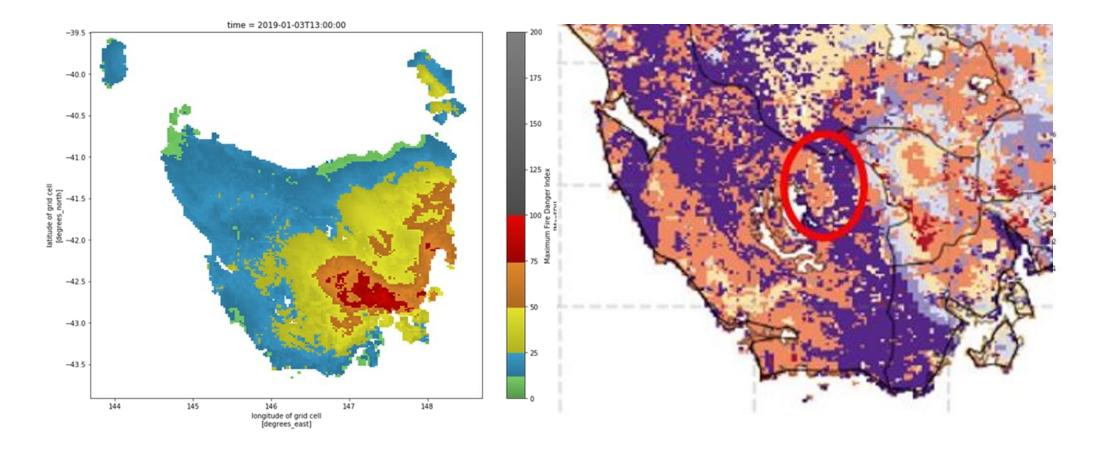




Generation of ratings and forecasts



Forecast fire danger



How did the forecasts perform?

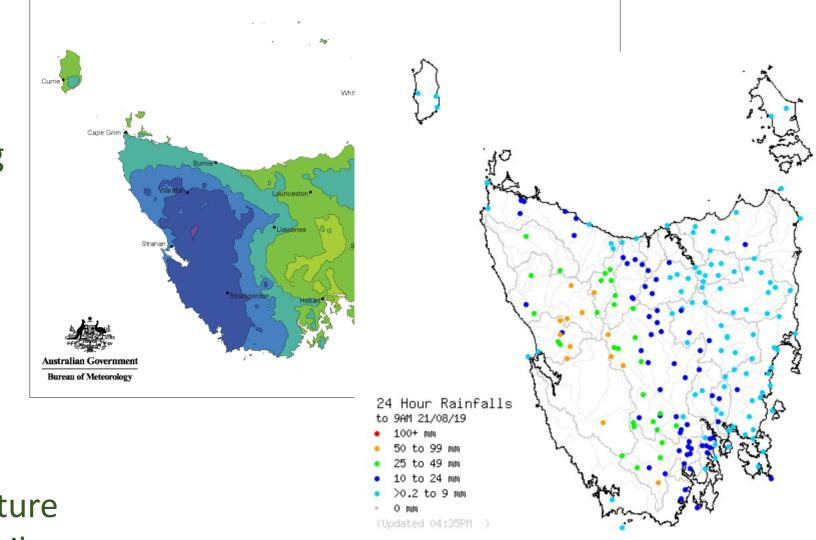
Rapid run through moorland

Burnt into forest in places, but held at edges in others



Limitations and prospects

Input data key: Soil moisture Fuel mapping



Modelling: Fuel moisture Organic soils...

In summary

ADFRS forecast integrates fire behaviour model output

Not only improved forecast, easier to assimilate

Of course, a lot of scope for improvement

AFDRS modular framework set up to permit this.



Australian Government

Bureau of Meteorology

Thank you...

Paul Fox-Hughes 03 6221 2051 paul.fox-hughes@bom.gov.au